#### **QUICK IMPACT** of pilot project in Afar region<sup>\*</sup>



Productive oasis created in 3 years: Harnessed flood water re-greens degraded rangelands

46 ha of unproductive land turned to farms



Increased food self sufficiency: Growing food and forage led to less reliance on food aid

8 food-feed crops introduced



More sustainable pastoral systems: Increased feed and water access around the year

**10-12 t/ha** biomass produced

Proven potential for scaling up: Set for replication in entire Afar, Somali region and Omo-Gibe basin

**3.5 M ha** can benefit from this technology

# Flooding events turned into farming opportunities

#### THE CHALLENGE

- Land degradation robs livelihoods of lowland pastoralists in Chifra.
- Floods from the highlands, dwindling rains and overgrazing make it worse.
- Conflicts over scarce resources and dependence on food aid increase.
- Urgent need for creating options for pastoralists.

Innovation transforms livelihoods of pastoralists in Ethiopia

#### **AN INNOVATIVE SOLUTION**

- Water Spreading Weirs: To capture and spread the torrential flood emerging in the neighboring highlands to low-lying rangelands and crop fields, five weirs were built based on land suitability studies.
- Working together: Joint planning and execution between community leaders, landscape and crop researchers and development agents using a combination of good agronomy, remote sensing and GIS-based maps yielded positive results.
- **Success draws attention:** Seeing the results, pastoralists were willing to take up farming. It created local confidence, drew government attention and benefited pastoralists.



Growing food-feed crops

2018





#### Magnitude of recurrent floods and droughts in Eastern and Southern Africa

The major victims of recurrent drought and flood are predominantly pastoral and agropastoral communities, inhabiting low-lying downstream areas.

#### Impact of drought

Low-lying plains in East Africa receive **limited and unreliable rainfall**. The impact of drought has been already felt in the last three decades. The effect is aggravated by **degradation of rangelands** and limited capacity of pastoralists to respond to these extreme events.

As recent as in 2016-2017, millions of people were under **extreme risk of food deficit due to drought** in Eastern and Southern Africa.

#### Major countries affected include:

- Kenya South Sudan Malawi Zimbabwe
- Ethiopia Somalia



#### Impact of climate change: Disappearing seasons in Afar

- *Kerma* which is the **primary rainy season**, historically spanned four months from mid-June through mid-September. It is now limited to the month of mid-July and August.
- **Dedaa** which occurred as occasional rainfall in mid-December has disappeared.
- **Segum** which occurred in March and April as a minor rainy season has disappeared entirely.

#### **Impact of floods**

Floods erode livelihoods regularly by:

- Destroying household assets
- Eroding fertile soils
- Creating large gullies
- Destroying farming and grazing lands.

These extreme events are expected to get worse due to climate change and variability (Gummadi et al. 2017).

#### ► Ethiopia

**300,000** people, mainly in the regions of **Gambella**, **Afar and Oromia** were affected by flood in 2017 (UNICEF, 20 Sep 2017).

>500,000 people are at risk of flooding on yearly basis as extreme events are expected to continue (GoE, 2018).

#### Kenya

>300,000 people were forced to flee and at least 186 people died due to incessant heavy rainfall in 2018. The rain caused overflow of dams and rivers, submerging crops and washing away homes (Reuters 4 July 2018).

#### Zambia, Malawi and Mozambique

The 2019 flood has affected >260,000 people across the three countries. (The Guardian 19 March 2019). Recurrent floods in the Zambezi river have affected humans and livestock through drowning and landslides, reduction in crop production, displacement of people, and damage of assets and infrastructure.



"What's left is only the names of the seasons."

Ahmed Wogris, Lead agropastoralist



Capacity building of pastoralists: Classroom and field training in agronomy and farm operations was given to willing and lead pastoralists.

#### Providing alternatives for pastoralists seeking new livelihood options

# Factors that compelled communities to turn to agropastoral systems

Until the 1970s, traditional pastoralism used to be a successful livelihood strategy in drought-prone East African lowlands, where the rainfall regime is low and unreliable, and where mobility was essential for ensuring access to critical water and feed resources. It also provided **space for the rangeland to regenerate**.

However, the traditional livelihood strategy has been increasingly constrained by:

- **Decreasing productivity of rangelands** to supply required grazing and watering points;
- Local conflicts due to competition for vital resources;
- Increasing pressure on communal land by foreign agricultural investments;
- Increasingly sealed regional and country borders due to political tensions;
- Rangeland degradation resulting in negative impacts on the ecosystems, livestock production and livelihoods;
- Climate and market risks;
- Low resource base of the dry lowlands requires substantial time to provide ecological and economical services.

Over the years, pastoralists have adopted and changed many management strategies:

- **Burning and mobility** were twin strategies, though burning is no more practiced.
- **Participatory area enclosure**, reseeding and fertilizer application was used to rehabilitate degraded rangelands. However, poor coordination between stakeholders servicing rangelands impaired progress.
- Water scarcity remained a major challenge, overriding all the other rangeland investments.

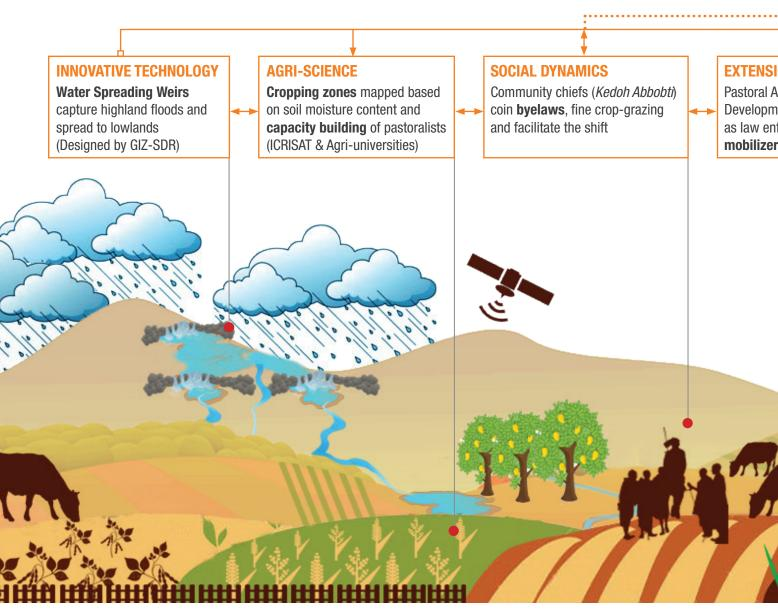
#### Constraints of spate irrigation systems in use:

- **High maintenance requirement**, particularly in low-lying flat areas receiving floods with high intensity and high sediment load, especially of coarse material;
- High labor demand, particularly in peak seasons;
- Unpredictability of the runoff for downstream users;
- **Destruction of farms and rangelands** due to uneven flow and distribution;
- Frequent loss of top soils due to high flood;
- Agropastoral communities rarely benefit from spate irrigation due to their mobility.

In the given scenario, the need for new rainwater management systems was strongly recognized ► See page 6

# Greening degraded rangelands using the Innovation System approach:

## The big shift to agropastoralism





#### Impact of Water Spreading Weirs

- Soil moisture is raised
- · Soil loss is arrested
- Flood velocity reduced
- Excess flood is drained



#### **FARMING IMPACT** 2016 2017

Sorghum, maize, mungbean, cowpea and teff were grown in 24 ha

**5 t/ha** Maize yield 10 t/ha Biomass 12 t/ha **Elephant grass** biomass

2 t/ha Mung bean yield

Farming area expands to 46 ha. Elephant

grass, pigeonpea and lablab crops introduced

52 households take up farming

#### 2018

Mango seedlings were planted

**Capacity building outcome:** Agropastoralists learn to gauge soil moisture and take their own cropping decisions.

#### Law-abiding pastoralists

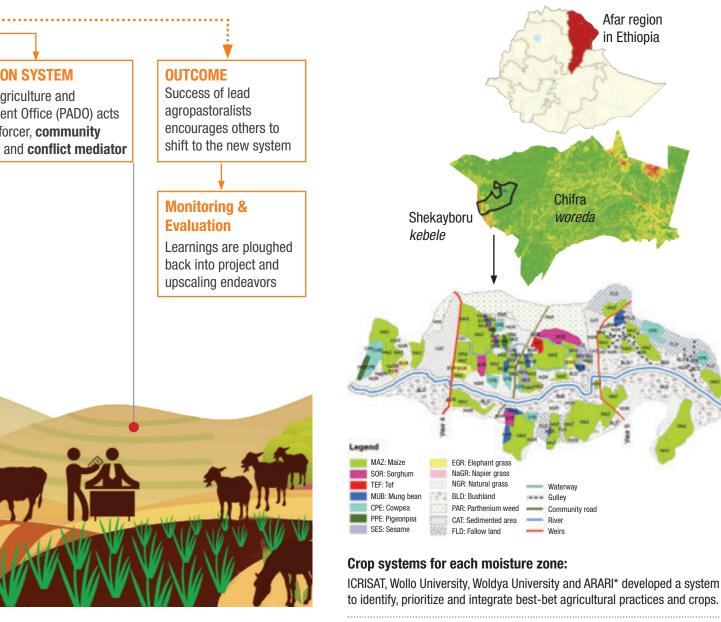
Only 8 cases of penalty were reported in one year unprecedented in a pastoral community! The byelaw stipulated that if fenced crop and fodder is damaged by animals, the owner of the animal would be fined 100, 200 and 300 birr per animal in the first, second and third incidences, respectively. Recurrent law breakers were referred to PADO for stronger action.

4

Flood water analysis

**ICRISAT** prepared the GIS maps for the period 2015 -2018 for entire Afar region using Sentinel satellite data.

# Pilot project at Shekayboru kebele in Chifra woreda of the Afar region



\*Amhara Regional Agricultural Research Institute

#### **Future steps**

Flood analysis of Afar region shows flood-based farming potential:

**550,000 ha** in *Belg* (Short rains)

**1.2 million ha** in *Meher* (Main rainy season) Pilot to be upscaled in Shebelle and Genalle basins in Somali region and Omo-Gibe basin



#### Upscaling technologies

Bureau of Pastoral Agriculture and Development is expected to take up the oversight and outscale to multiple communities.

#### **SOCIAL IMPACT**

#### Influence on policy

The success of the pilot project led to government interest in replicating it in the Afar region and beyond. Government cabinet ministers visited the project site more than once.



#### Empowerment

Local leaders were recognized and they participated in local administration meetings. Women play a greater role in farming.



### Social benefits

Construction of **schools** and **health post** were taken up by the local administration as communities settled.

#### An alternate method of flood management using Water Spreading Weirs

Case study of pilot project at Shekayboru kebele in Chifra woreda of the Afar region

#### Land

Chifra district is located in Zone 1 of Afar regional state of Ethiopia near the base of the eastern escarpment of the Ethiopian highlands.

#### Climate

Project site (yearly average) Rainfall: 200-500mm

Short rains (belg):Long rains (meher):Temperatures:March-AprilJuly-August28-40°C

**Neighboring Amhara highlands:** Receive about **1,000 mm** rainfall in just two and half months' time.

The area has as arid and semi-arid climate with low and erratic rainfall and high temperature. Extreme weather patterns like drought and intermittent dry spells are common.



#### People

- Semi-settled pastoralists
- · Heavily relied on food aid

School enrolment	Literacy
<b>27-32</b> %	> 85% are illiterate

#### Technical innovations for adaptive management of flood-based land restoration

#### Construction of Water Spreading Weirs:

Inspired by the ancient Nabataan system

**GIZ-SDR built five cascaded weirs** with an average distance of 50 to 180 mts from each other, depending on contour, flood intensity and sediment load. The weirs were built in the foot slopes of Tehuledere mountains of the Amhara region in 2014-2015 to regulate seasonal floodwaters, reduce runoff and minimize erosion.

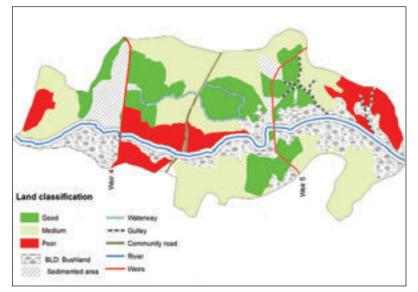
#### Design of the weirs:

- Made of natural stone and cement
- Consist of a spillway in the dry riverbed
- Lateral abutments for stabilization
- Wing walls span the width of the valley.

Given the high rainfall (950 mm per year) at Tehuldere and shallow soils, it produces seasonal high intensity flash floods. The run-off was collected from a large area of these watersheds and directed to flat plains in the lowlands. The weir ensures that soil moisture increased and soil loss arrested while making provision for draining excess water.

#### GIS-based farm-level land suitability map

**Measuring soil moisture variability:** The flow path and intensity of water spreading in the plain (above and below the weir) is controlled by the *in-situ* microrelief, slope, height difference between the valley and plain surface, and flood volume. These landscape characteristics contributed to varied soil moisture regimes, flow direction and intensity above and below the structures,



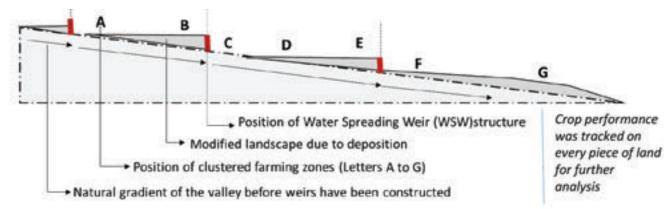
which created huge soil variability.

Recurrent measurements were made using soil moisture sensor (TDR-300, Spectrum technologies) at a soil depth of 0-20 cm and 21 to 40 cm in multiple directions from the weirs. The entire field was tracked using GPS in order to locate plots with similar soil moisture regime and soil nutrient levels, which was used to classify the landscape into different land-use categories.

A GIS-based solution guide was designed to guide extension workers and farmers to target their farm plots with differing management options.

#### Changing land quality due to floods

The flood emerging from the highlands carry significant load of soil and sediment to downstream sinks. The sediment-laden flood create differing land quality within the landscape. The different land parcels which had significantly different crop performance and yield were grouped into at least **four crop management zones** depending on the water holding capacity of the soil, soil texture and crop performance. (see below)





**Zone 1:** This parcel was located immediately above the weir (B & E), where flood velocity is very high and sediment load is highest. In this zone, crop and fodder choices were highly limited by waterlogging after floods and sediment loads afterwards.



Zone 3: These farms are located on the outskirts of the weirs (G) on patches with higher slope and in areas where the weir limited natural overflow of water (C). They received flood during high flows and rain showers. The zones were mostly well-drained, shallow and suitable only for drought-resistant and early-maturing crops as well as grasses. This zone covered the largest area with a potential of increasing in size in the future. This zone also requires improved flood management along with water-saving technologies and practices.

#### Crop allocation based on moisture regime

High moisture: Maize and sorghumLow moisture: Early-maturing legumes/grasses2016: Local varieties of maize and sorghum were grown but they failed due to short flooding seasons.



Zone 2: It is predominantly a wet-zone (D & A). moistened mainly through flood reversal and subsurface lateral flows. A similar parcel of this category was located immediately below the WSW structures, which receive steady floods where the flow intensity is slowed down and spread by the structures. This part of the farm was found to be highly suitable for agricultural production.



**Zone 4:** These areas (F) had a concentrated flow with high speed and volumes, extended submerged conditions as well as abrasive forces to sensitive species. Any crop or forage planted in this parcel could be washed away.

**2017:** Early-maturing, drought-resistant varieties of maize (**Melkassa-4 and Melkassa 2**) and sorghum (**Girana**) along with drought-resistant legumes, mainly mung bean and pigeonpea and drought-resistant forage grasses were grown with very good results.

#### Scaling up technologies in other areas of Afar

**Yallo district:** Three successive weirs were built in Yallo district, Wokriede *kebele* in Northern Afar in 2016 and 2017. Agricultural operations started in the main season of 2018. In Wokriede, excessive runoff was collected from drought-prone nearby local hills as it does not neighbor with highlands. There was no experience in agriculture (growing of food and feed crops) in the locality before the arrival of this project. It is inaccessible and far away from market opportunities.

**Ewa district:** Three weirs were also built in Ewa district and agricultural operations started in the main season of 2018. All the crops grown in the Chifra project site are grown in these two regions.

**Flood analysis for entire Afar region** was done from July-August (2015-18) using Sentinel-1 satellite data. The potential area for flood-based farming during *belg* and *meher* seasons was 550,000 and 1.2 million ha, respectively. Interventions in this area could make Afar food secure and reduce its vulnerability significantly.

#### **Opportunities in Somali and Omo-Gibe regions**



# Geo-spatial products from ICRISAT to support similar initiatives include:

- Crop type/intensity maps
- Length of growing periods
- Spatial modeling (prioritization)
- Simulated yield estimations and impact
- Tracking adoption of NRM technologies
- Land-use changes
- Abiotic stresses
- Impact assessment







\***Reference:** Amede et al. 2019. Facilitating negotiated transformation from pastoral to sustainable agropastoral systems through flood-based land restoration in drought-prone regions of Afar, Ethiopia (under review).

**Citation:** Tilahun Amede, Elisabeth Van den Akker, Wolf Berdel, Christina Ketter, Gebeyaw Tilahun, Asmare Dejen, Gizachew Legesse, Hunegnaw Abebe and Mezgebu Getnet. 2019. Flooding events turned into farming opportunities: Innovation transforms livelihoods of pastoralists in Ethiopia. Policy Brief 13, ICRISAT.



Conceptualization and editing: Jemima Mandapati Design: Meeravali SK; Strategic Marketing & Communication, ICRISAT Photos: GIZ/ICRISAT



#### **Contact:**

Dr Tilahun Amede (t.amede@cgiar.org) Address: ICRISAT-Ethiopia; (c/o ILRI) PO. Box 5689, Addis Ababa

Dr Elisabeth Van den Akker GIZ SDR, elisabeth.akker-van@giz.de

