CGIAR RESEARCH PROGRAM ON WATER, LAND AND ECOSYSTEMS



RESEARCH PROGRAM ON Water, Land and Ecosystems





COMMUNICATIONS GUIDELINES





















CONTENTS

03	INTRODUCTION	12	COLOR PALETTE
04	WLE PROGRAM DESCRIPTION The name of WLE Referring to WLE	13	TYPOGRAPHY Fonts Styles
	Referring to partners Tagline When to use the tagline Boilerplate Vision Mission	14	GRAPHIC ELEMENTS Lines and blocks Circles Watermarks
05	Contact WLE MESSAGES	16	TEMPLATES Stationary Visiting card
06	WLE LOGO Logo Exclusion zone Do's and don'ts Minimum sizes Logo on background		Email signature Presentation templates Document templates Flyer Postcard Event banner Icons
07	WLE PROGRAM BRANDING Program level: Logo and placement	22	WEBSITES
	Co-branding at program level	23	SOCIAL MEDIA
08	WLE PARTNER BRANDING Partner level	24	FILM INTRO/EXTRO
	Co-branding for partners WLE with partner branding	25	PHOTO GUIDELINES
09	WLE REGIONAL BRANDING Focal region level	26	PUBLICATION GUIDELINES Open access Informing WLE Standards and styles
09	DONORS		Standards and Styles
10	ACKNOWLEDGMENTS CGIAR Fund acknowledgments WLE-funded research outputs Acknowledging the CPWF		

INTRODUCTION



RESEARCH PROGRAM ON Water, Land and Ecosystems



The communications guidelines of the CGIAR Research Program on Water, Land and Ecosystems (WLE) are for use by all those involved in developing or producing communication and other materials for the program.

WLE is a dynamic, multi-layered program that is constantly evolving, and these guidelines should guide the production of promotional materials.

While we want to maintain flexibility, consistent branding across all types of media will help WLE communicate its messages and goals to partners and users of WLE research.

Overall these guidelines attempt to explain how to apply WLE's messages and identity at three levels:

- WLE program: This is the overall coordinating body of WLE, which provides guidance and strategic direction. It includes the flagships and core themes as well as a focus on WLE global level outcomes.
- WLE focal regions: WLE is establishing strong linkages and partnerships in a number of regions. Branding will need to be consistent across these regions, but we will also allow for context-specific communications in each region.
- Partners: WLE is at its core comprised of 11 CGIAR partner centers and the Food and Agriculture Organization of the United Nations (FAO). It is important they are centrally recognized throughout WLE communications.

These guidelines will evolve over time along with the program. If you come across something that is confusing, does not answer your questions or apply to your particular situation, please contact us and we can develop a solution together.

This document and related files are available at: wle.cgiar.org/resources/identity




Photo: Neil Palmer/CIAT

THE NAME OF WLE IS

Official name: "CGIAR Research Program on Water, Land and Ecosystems"

Operating name: WLE

Standard reference: the CGIAR Research Program on Water, Land and Ecosystems (WLE). This maybe shortened to "WLE" after the first full mention of the name.

REFERRING TO WLE

- Only reduce "CGIAR Research Program" to the acronym "CRP" in external documents if the full name has been spelled out already.
- Do not use the program number (e.g., CRP 5)
- Ensure that the official program name is written in title case (capitalize the first letter of each word, except conjunctions).
- Use 'and', not an ampersand, in the official program name.
- A prominent reference to the official program name should feature in all relevant publications (featuring the component logo prominently will suffice).
- When describing WLE, do not reorder the words in the name. Its identity as a CGIAR Research Program should be made clear as in the following examples:

WLE, the CGIAR Research Program on Water, Land and Ecosystems

Water, Land and Ecosystems (WLE), a CGIAR Research Program

REFERRING TO PARTNERS

The organizations that have formed WLE are called 'partners' of the program. It is important to be accurate and consistent and use the term 'partners' and not alternatives, such as 'members.'

TAGLINE

Uniting agriculture and nature for poverty reduction

WHEN TO USE THE TAGLINE

Use the tagline for all communication materials such as publications, presentations, posters, etc. If in doubt, please contact the WLE communications team. The tagline can be typeset on a single line or on multiple lines. It should be in sentence case, as follows:

"Uniting agriculture and nature for poverty reduction"

not "Uniting Agriculture and Nature for Poverty Reduction"

BOILERPLATE:

For use in publications, press releases, web pages, etc.

FG The CGIAR Research Program on Water, Land and Ecosystems (WLE) combines the resources of 11 CGIAR centers, the Food and Agriculture Organization of the United Nations (FAO) and numerous national, regional and international partners to provide an integrated approach to natural resource management research. WLE promotes a new approach to sustainable intensification in which a healthy functioning ecosystem is seen as a prerequisite to agricultural development, resilience of food systems and human well-being. This program is led by the International Water Management Institute (IWMI), a member of the CGIAR Consortium, and is supported by CGIAR, a global research partnership for a food-secure future. wle.cgiar.org

The boilerplate text provides a standard and consistent way to explain WLE.

"

It cannot be altered and should be used

- in press releases
- in website descriptions of WLE (e.g., in 'About' sections)
- when WLE is described in publications such as reports, flyers, briefs, etc.

VISION

A world in which agriculture thrives within vibrant ecosystems, where communities have higher incomes, improved food security and the ability to continuously improve their lives.

MISSION

WLE seeks to develop a body of evidence that ecosystem and resilience-based approaches are economically viable and sustainable on a wide-scale and propose options in achieving this.

CONTACT

Key contacts to include on communication products:

CGIAR Research Program on Water, Land and Ecosystems 127 Sunil Mawatha, Pelawatte, Battaramulla, Sri Lanka Tel: +94 11 2880000, 2784080; Fax: +94 11 2786854 Email: wle@cgiar.org Website: wle.cgiar.org Agriculture and Ecosystems Blog: wle.cgiar.org/blogs

WLE MESSAGES



Photo: Georgina Smith/CIAT

Global agriculture is one of humanity's great success stories. Never has the world produced so much food. But this success masks two uncomfortable truths:

- Agriculture has impacted our natural resource base more than any other sector or activity. More than one-third of the world's land area is already used for agriculture, and food demand is projected to grow by 60% from 2005 to 2050.
- For some of the poorest and most marginalized, securing enough nutritious food remains a constant struggle. Whether making a living on rural plots or subsisting on the urban margins, millions of people don't have access to a balanced diet.

If we continue down this path, our food systems face potential collapse. It doesn't have to be this way. A growing body of research demonstrates that if we approach agriculture differently, we can grow all the food we need, at a cost that all can afford, while improving natural systems. This is the aspiration of the CGIAR Research Program on Water Land and Ecosystems (WLE).

WLE's vision is for agriculture to thrive alongside and within the vibrant ecosystems that support it, while it delivers enduring prosperity for farming communities.

Smallholder farmers and the people who support them feed the world. This is why we need to ensure they live in good health, enjoy food and nutritional security, and have equitable access to the inputs and resources they need to continuously improve their livelihoods. To achieve these goals sustainably and equitably, we will need to ensure that the ability to withstand shocks and even bounce back – resilience – is embedded into community life.

WLE carries out more than 140 research projects focused on six thematic areas of research around the developing world, guided by the hypothesis that sustainable intensification not only can contribute to ecosystem health and a more equitable world, but also is both economically viable and possible on a large scale.

WLE combines a mix of new research and up scaling of existing initiatives to identify geographically relevant solutions and the necessary incentive frameworks for their sustainable adoption. We believe we can create an inclusive agenda for change, delivering sustainable growth and, at the same time, guaranteeing the wise use of our natural assets. In order to ensure sustainable intensification efforts are equitable and gender sensitive, WLE seeks to understand women's access to resources, strengthen their ability to influence decisions and enable them to reinvest profits from agriculture production back into their lives (i.e., in savings, schools, farming).

WLE's approach provides the basis for other commodity- and systems-based CGIAR Research Programs by emphasizing the multi-functionality of agricultural landscapes and exploring the trade-offs, costs and benefits of different pathways to sustainability. This is done at farm, landscape, national and regional levels and involves working with multiple sectors. We do this by examining how non-agriculture development agendas impact and influence the agricultural sector.

WLE LOGO

LOGO

The WLE logo has been developed by the CGIAR Consortium Office. The logo should be used on all public program outputs. It should not be altered or manipulated in any way.



RESEARCH **PROGRAM ON** Water, Land and **Ecosystems**

Available at: wle.cgiar.org/identity File name: WLE logo

DO'S AND DON'TS

RESEARCH (\mathbf{X}) **PROGRAM ON** Water, Land and **Ecosystems**

The logo should always contain the wheat symbol with the 'CGIAR' logotype embedded in it.



Do not manipulate the logo. Condensing, expanding, or skewing it can damage its balance and degrade the brand.

RESEARCH **PROGRAM ON** Water, Land and CGIAR **Ecosystems**

The WLE logo has been designed as a unit and should always be resized proportionately.



Do not add any effects, outlines, shadows or a bounding box to the WLE logo.

MINIMUM SIZES



The text on the logo should always be large enough to be legible.

A general guideline is to not reduce its size to less than 2.5 cm wide for print and 275 X 100 pixels for digital applications.

LOGO ON BACKGROUND



50%

EXCLUSION ZONE

RESEARCH PROGRAM ON Water, Land and **Ecosystems**

When used against a background, the logo should be reversed out of WLE blue or black or a tint of either not less than 50%.

The logo should not appear on complex photographic backgrounds, but may be used on a clear sky or area with simple detail.





an exclusion zone that must remain clear of typography, the edge of the page, and any other graphic device, including details within a photographic background. The formula shown above should be applied to all sizes of logotype reproduction.

WLE PROGRAM BRANDING

PROGRAM LEVEL: LOGO AND PLACEMENT

This section contains instructions for logo use and placement on all WLE program level communication and outreach materials. This includes all materials produced by the flagships and core themes. The main principles are that the WLE logo is accompanied by the IWMI logo and the partner strip shown below. The WLE logo should be placed on the front cover, while the partner strip can be used on the front or back cover to allow for flexible design. Our only requirement is that partners be recognized consistently.







File name: WLE IWMI logo

CO-BRANDING AT PROGRAM LEVEL





File name: WLE Co-branding Program - double

Partners' logos are always arranged from left to right in alphabetical order as follows: Bioversity International, CPWF, CIAT, CIP, FAO, ICARDA, ICRISAT, IITA, IFPRI, ILRI, ICRAF and WorldFish. Single and double line versions of the co-branding are available.

WLE PARTNER BRANDING

PARTNER LOGOS

WLE recognizes the need to have a contextualized identity that can be used by partners and the focal regions. At the partner level, WLE supports a contextual identity where partners and focal regions are highlighted/acknowledged. When producing WLE-related material where the research activity/project is led by a partner organization that is not the lead center (i.e., IWMI), the partner center's logo can be used alongside the WLE logo as shown in this example.



PARTNER

INTERNATIONAL FOOD POLICY RESEARCH INSTITUTE

RECOGNIZING OTHER PARTNERS


When partners or regions use their own logo next to the WLE logo, the following co-branding should be used. A two line version is also available.



Available at: wle.cgiar.org/identity File name: WLE Co-branding Partners and Regions - single (or double)

RECOGNIZING WLE

Affiliation to WLE can be represented by either using the WLE logo on the top right hand corner of the page (where possible) in its corporate color, or by using the WLE logo in white against the partner's corporate color.





integrated termite management for improved rainwater management: A synthesis of selected African experiences





WLE REGIONAL BRANDING

FOCAL REGION LEVEL

Guidelines are being developed for each region. Logos in regional branding will emphasize the regional partners.

Any organization, group or institution that receives funding from the WLE focal region programs shall submit a high-quality electronic copy of their logo in PNG and .ai formats. Partner logos will be used on outreach materials, publications and online media as appropriate.



RESEARCH PROGRAM ON Water, Land and Ecosystems



DONORS

WITH DONORS

WLE recognizes that donors may have their specific branding and identity requirements. For WLE-related materials, donor guidelines should also be acknowledged. Please contact the WLE communication team and we will help you develop a specific set of guidelines that meet everyone's requirements. Where requested, donor support of WLErelated activities and programs should be acknowledged. The correct logos should also be requested from the donors.

EXAMPLE

WLE MEKONG

The Australian government supports several WLE Greater Mekong projects and must be acknowledged. From the Australian government's branding guidelines for implementing partners:



"The updated Australian Aid Identifier should be used to identify all Australian Government funded development programs or projects overseas, and material associated with the projects, including signage, food bags, water tanks and buildings."

In cases where there is no space for the logo, a text-based acknowledgement may be used as in the examples below:

This is an initiative of the CGIAR Research Program on Water, Land and Ecosystems (WLE) in the Greater Mekong, funded in part by the Australian Government.

Or

The CGIAR Research Program on Water, Land and Ecosystems (WLE) is supported by (Please insert the relevant donor name here).

ACKNOWLEDGEMENTS

When acknowledging support of a bilateral donor and WLE for research carried out by a research center, a disclaimer is not required but can be added based on center and donor requirements (if any); an example is provided below:

This research is part of project X and funded by donor Y. The project is also supported by the CGIAR Research Program on Water, Land and Ecosystems (WLE) and CGIAR Fund Donors.

All statements should either be hyperlinked to the CGIAR Fund Donors webpage or include this url on print copies: http://www.cgiar.org/who-we-are/cgiar-fund/fund-donors-2/

CGIAR FUND ACKNOWLEDGMENTS

All CRP communication products, whether online or in hard copy form (e.g. publications, press releases, newsletters, website stories, blogs, posters, etc.) must acknowledge support received by donors via the CGIAR Fund. It is recommended that one of the following statements be used:

This research is supported by CGIAR Fund Donors

Or

This work is supported by CGIAR Fund Donors

Or

We would like to thank all donors who supported this work/research [choose one] through their contribution to the CGIAR Fund.

All statements should either be hyperlinked to the CGIAR Fund Donors webpage or include this url: http://www.cgiar.org/who-we-are/cgiar-fund/fund-donors-2/

ACKNOWLEDGING THE CPWF

When referencing work carried out under the CGIAR Challenge Program on Water and Food (CPWF), a partner of WLE which was concluded in 2013, include the following acknowledgement:

This article is based on data collected for the project (Insert name of CPWF project here)—a part of the (insert program/initiative name here) CGIAR Challenge Program on Water and Food, a partner and funded by the CGIAR Research Program on Water, Land and Ecosystems.

WLE-FUNDED RESEARCH OUTPUTS

WLE has identified four types of project acknowledgements which require different approaches.

FUNDING TYPE	WHICH PROJECTS FALL INTO THIS	TYPE OF PRODUCTS	SUGGESTED ACKNOWLEDGEMENT TEXT
Fully funded WLE initiated project	Focal Regions + Innovation fund + Gender and	Acknowledgement in reports, publications, communication materials and websites	This project is part of the CGIAR Research Program on Water, Land and Ecosystems (WLE) and supported by CGIAR Fund Donors.
project	ESR Core theme activities		All statements should either be hyperlinked to the CGIAR Fund Donors webpage or include this url on print copies: http://www.cgiar.org/who-we-are/cgiar-fund/ fund-donors-2/
Windows 1+ 2 funded projects with no other contributions	Projects which are fully funded through WLE	Acknowledgement in partner- published materials such as reports, publications, communication materials and websites. This includes listing authors, their affiliation organization and co-branding with WLE and the organizations who have undertaken the work.	This project is part of the CGIAR Research Program on Water, Land and Ecosystems (WLE) and supported by CGIAR Fund Donors. The research was conducted by a team of scientists based at the Center X and partner Y. All statements should either be hyperlinked to the CGIAR Fund Donors webpage or include this url on print copies: http://www.cgiar.org/who-we-are/cgiar-fund/ fund-donors-2/
Windows 1+2 funded projects with other contributions	Projects which have support from other donors	Acknowledgement in partner- published materials such as reports, publications, communication materials and websites.	This project is part of the CGIAR Research Program on Water, Land and Ecosystems (WLE) and supported by XX donors and CGIAR Fund Donors. The research was conducted by a team of scientists based at Center X and partner Y. All statements should either be hyperlinked to the CGIAR Fund Donors webpage or include this url on print copies: http://www.cgiar.org/who-we-are/cgiar-fund/fund-donors-2/
Windows 3 and Bilaterally funded projects	Projects that are fully funded by other donors but get some institutional funding from WLE	Acknowledgement in reports, publications, communication materials and websites	This research is part of project X and funded by donor Y. The project is also supported by the CGIAR Research Program on Water, Land and Ecosystems (WLE) and CGIAR Fund Donors. All statements should either be hyperlinked to the CGIAR Fund Donors webpage or include this url on print copies: http://www.cgiar.org/who-we-are/cgiar-fund/ fund-donors-2/

COLOR PALETTE

CORE COLOR PALETTE

PRIMARY COLOR

WLE Blue is the primary color used throughout WLE's communication material.

Pantone	: 157-8	3 C	
	157-	вU	
RGB: R:	148 G	200 B:6	2

CMYK: C:48 M:0 Y:100 K:0

COMPLEMENTARY COLOR

WLE Green is used to complement the primary color.

TERTIARY COLOR

CMYK: C:100 M:68 Y:0 K:0

Pantone: 104-8 C 104-8 U RGB: R:0 G:93 B:172

Tertiary colors and their shades can be used in instances where a wider variety of design options are desirable.



TYPOGRAPHY

FONTS

Typography is used to differentiate sections of information such as headlines, text or captions. The Arial typeface has been selected for use in WLE's visual identity for its clean look and ubiquity in most computer software.

ARIAL

ABCDEFGHIJKLMNOPQRSTUVWXYZ abcdefghijklmnopqrstuvwxyz 1234567890@#\$%^&*()_+

ARIAL Bold is the typeface used for headlines, main titles and key communication messages/statements in all WLE communications.

Headings should always be in capital letters. Never apply type effects such as shadows and outlines, to the typeface.

The secondary typeface of the WLE identity system is Arial, which should always be used for subheads, body copy and captions.

Other forms of the Arial typeface, such as Arial black or Arial narrow, should not be used.

STYLES


TEXT STYLE DESCRIPTION

TITLE:	ARIAL, 20 PT, BOLD, BLUE
SUB TITLE:	Arial, 14 Pt, Gray
AUTHOR(S):	Arial, 12 Pt, Black
HEADING 1:	ARIAL, 16 PT, BLUE
HEADING 2:	ARIAL, 14 PT, BLUE
HEADING 3:	ARIAL BOLD, 11 PT, BLUE
HEADING 4:	ARIAL BOLD, 11 PT, BLACK
BODY TEXT:	Arial, 11 Pt, Justified, Black
LIST:	Arial, 11 Pt, Justified, Black, Bullets: bright blue square
HYPERLINK:	Normal, Underline, Black e.g. http://wle.cgiar.org
CAPTIONS:	Arial 8 Pt, Justified, Black
REFERENCES:	Arial 8 pt, Justified, Black

GRAPHIC ELEMENTS

LINES AND BLOCKS

Lines and blocks of color can be used in a wide variety of ways to create a distinct visual presence across print, outdoor or online communication. They can be many different sizes, widths, and styles, used vertically or horizontally, and in different shades of colors from the WLE color palette.



ISSUES WE ADDRESS	S			
identify innovative options that are sustai	WLE addresses the issues listed below by conducting ecosystem and landscape analysis and synthesis to identify innovative options that are sustainable, financially viable and equitable. We address problems from multiple angles and assist decision makers to understand trade-offs and synergies of different solutions.			
REGENERATING DEGRADED LANDS	REGENERATING DEGRADED LANDS			
Land degradation adversely and productivity of about two billon hectares, or 23%, of landscapes under human use.	Up to 40% of the world's agricultural land is seriously degraded.			
INCREASING LAND AND WATER PRODUC	CTIVITY USING AN ECOSYSTEMS-BASED APPROACH			
Almost 90% of all agriculture depends on rain, but only 4% of the rainwater in Africa is used for agricultural production.	Groundwater reserves in Africa are about one hundred times greater than the amount of surface water.			
MANAGING VARIABILITY				
In 2011, extreme climate events resulted in an estimated \$200 billion of damage.	Every dollar spent on pre-disaster water infrastructure can save up to \$10 in disaster relief. Yet, 90% of aid is only delivered after a flood or drought has occurred.			
RECOVERING AND REUSING RESOURCE	s			
is expected to	Correction of the second seco			
EQUITY AND INEQUALITY				
Only 5% of the resources provided through extension services in Africa are available to women.	If women had the same access to resources as men, ram yields could increase Q2-30% and reduce hunger by 12-17% in developing countries.			
2 coiar research program on water, land and ecc	SYSTEMS			

WHERE WE WORK

WLE is a global program that works in eight regions where different research components and crosscutting themes are integrated to achieve and Northern Africa. maximum impact. The map depicts WLE's current WLE's focal regions are an important part of its At the regional level, WLE works in South Asia

East Africa (Nile and East Africa corridor) and West Africa (Volta and Niger basins). WLE also has a

significant portfolio of activities in Latin America, Southern Africa, the Indus Basin and Middle East

maximum impact. The map repeats water wate locations. The focal regions prioritize oppo (Ganges basin), Southeast Asia (Greater Mekong), to address large- and small-scale water and land development sustainability challenges.



ARE WOMEN BETTER STEWARDS OF THE ENVIRONMENT THAN MEN?

Understanding gender perspectives is key to improving sustainable intensification and pover lleviation efforts. WLE seeks to ensure that women omponent of WLE's vision of sus ricultural intensification

gender into all its research; and forge relationships that promote gender work in its focal regions.

use of gender-related data in hydrological modeling that quantifies the impacts of land management In Gondar, Ethiopia, for example, the International Center for Agricultural Research in the Dry Areas efficient cooking stoves in an effort to reduce the time women spend collecting fuel and to combat land degradation.

GRAPHIC ELEMENTS

CIRCLES


The 'circle' element is another graphic device that acts as a frame for information or text highlights. When used in color, this helps add a creative element to all WLE communication materials.



WATERMARKS

The CGIAR wheat symbol can be used as a 'watermark' background image. When used as background art, the symbol should be at least 500% larger than the CGIAR logo appearing on the same document. When using the symbol as a graphic background element on a white background, the symbol should be printed at no more than 7% ink screen of Pantone 104-8 C or U. If the symbol is to appear on a solid colored background, the symbol should print at 80% of the Pantone 157-8 green background color. When using the symbol as a watermark, the symbol should bleed off the bottom and sides of the page.

STATIONERY



Letterhead template File name: WLE Letterhead A4

VISITING CARD



Visiting card template for WLE staff File name: WLE Visiting Card





Visiting card template for WLE partner staff

EMAIL SIGNATURE

The WLE email signature should contain the following elements:

- Title: Arial, Font size 10.5, bold, blue (RGB: R:0 G:93 B:172)
- Official name of WLE: CGIAR Research Program on Water, Land and Ecosystems
- WLE led by IWMI logo
- URL to wle website: wle.cgiar.org
- URL to cgiar website: www.cgiar.org (this is a requirement of the CGIAR Consortium Office as defined in the 2014 branding guidelines for CGIAR document)

Other elements (optional)

- Telephone/mobile
- Skype
- Social media links

Staff who are exclusively employed by WLE (e.g., program director, management staff, etc.) should have the program name or acronym and their center in brackets after their name e.g., Name (WLE-IWMI); other staff should just include their host center, e.g., Name (IWMI).

The html version of the signature can be found here: wle.cgiar.org/identity

Title CGIAR Research Program on Water, Land and Ecosystems Tel : Skype: Twitter: WLE_CGIAR WLE website: <u>http://wle.cgiar.org</u>



www.cgiar.org

Follow us on:



PRESENTATION TEMPLATE





The WLE presentation templates provide program-branded, easy-to-use templates accommodating a range of slide format options.

The overall WLE powerpoint template (option 1) includes a composite WLE-IWMI logo (given that IWMI is the lead center) on the top right hand corner of the title slide, with the partner logo strip on the bottom. This can be used in situations where the lead center has to be given prominence, as in the case of internal center meetings such as annual research meetings.




WLE partner presentation template File name: WLE Partner Presentation Template

A second template has been developed in an effort to ensure the collaborative nature of the work done across WLE. Option 2 uses a singular WLE logo on the top right hand corner of the title slide with an overall partner logo strip that includes the lead center. This provides a means of showing all contributors and their affiliations. In this case, partners can use their logos alongside the WLE logo on the top right hand corner to ensure that their individual contribution is recognized.

DOCUMENT TEMPLATES

The WLE report template is program branded and includes styes for text, tables, colors and other document elements. A simpler memo version is also available.




File name: WLE Report Template

WLE report page

WLE report back cover

FLYER

File name: WLE Flyer



workawide are uncertoursnee, solve than half live in mostly rural areas in South Asia or Sub-Saharan Africa and eyb on subsistence faming, Emproyen their lives will depend on healthy ecosystems that support sustainable agricultural deepment, human well-being and resilient food systems.

⁶⁴ Our use of land, water and ecosystems is not sustainable. WLE is a unique global network linking disparate areas of environmental management, agriculture and poverly reduction together to meet development needs by identifying innovative and sustainable solutions to complex problems. 397 PAPETSED MARCENTRY CALL STIFFUNG COMMUTE

	Bevitalizin	Degraded	
	Agricultural	Ecosystems	
Integrating ecosystem	-		Increasing land and
solutions into policies			water productivity
and investments			1 1 1 1 1 1 1 1 1 1
	-		
	CORE THEME	CORE THEME	
	Ecosystem services and resilience	Gender, poverty and institutions	
Strengthening decision analysis	· · · · ·	S and the	Recovering and reusing resources
Gitta di analyza			record recorded
	Managing reso and comp		
	and comp	ung unu	
WHAT WLE IS DOING		Expected Outcome	25
WLE seeks to support policy-mal	terr primte	Established regiona	l programs focused on
sector organizations, donors and			ale investments while
incorporate sustainable and soci			ntial partners and clients.
practices into their investments	and decision-	-	
making processes. While WLE re	search has a		mber of decision-making rade-offs, costs and benefits
global reach, it also has establish	ed concentrated		hased investments at
work in four regions: the Ganges		different scales	based investments at
Nile-East Africa and Volta-Niger	regions.	unrerent scares.	
Sustainable intensification within	WIFrecognizes		er of global level processes
the competing demands on land			ture is viewed in relation
arising from urbanization, popul			ces including the Ramsar
demographic changes and clima	te change.		Intergovernmental Platform Ecosystem Services (IPBES).
For instance, WLE looks at reduci			
			f at least 1 million smallholde
urban footprint on ecosystems a	centives such		ia and sub-Saharan Africa
health through market driven in			SD 50 million of new
health through market driven in as developing promising busines			ed by WLE research around
health through market driven in as developing promising busines the safe reuse of human waste b	ased on 200 case		
health through market driven in as developing promising busines	ased on 200 case		ral water management.
health through market driven in as developing promising busines the safe reuse of human waste b	ased on 200 case		ral water management.

POSTCARD

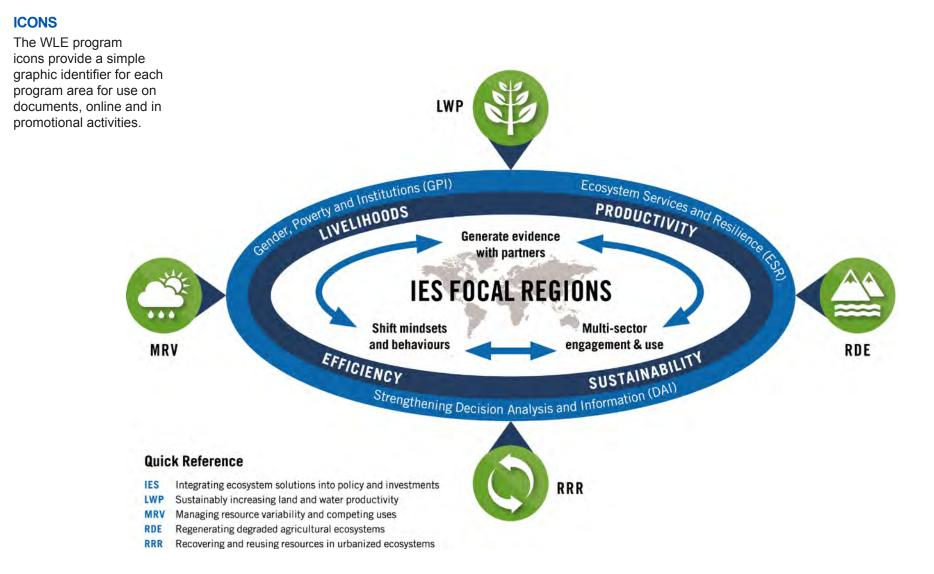
File name: WLE Postcard



EVENT BANNER

File name: WLE Event Banner (portrait and landscape)






WEBSITES

WLE communication staff can support you in:

- 1. Thinking through your website providing ideas on strategic development, branding and promotion;
- 2. Providing space on the WLE website; and
- 3. Providing options on how to link and ensure the website is reaching its target audiences. When WLE is a major supporter, the logo should be on the front page.

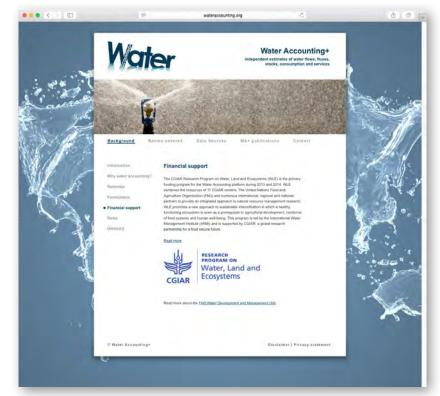
EXAMPLE



WLE logo on the www.wateraccounting.org home page

USE OF LOGO ON PARTNER WEBSITES

When the site is based on WLE support through a partner, WLE should be acknowledged as one of the sponsors on the About page of the website.



WLE logo on the www.wateraccounting.org Financial Support page

SOCIAL MEDIA



Facebook: https://www.facebook.com/waterlandeco/







Slideshare: http://www.slideshare.net/wle_cgiar_media



Youtube: https://www.youtube.com/channel/UCJjNSe5gMbJgdqSjzTRCpdw/feed



Flickr: https://www.flickr.com/photos/waterlandeco/

FILM INTRO AND EXTRO

Animated logo and tagline used for the beginning and end of videos and multimedia products.







File name: WLE Film Intro-Extro

PHOTO GUIDELINES

The WLE Flickr collection can be found here: https://www.flickr.com/photos/ waterlandeco/

The WLE Flickr account is managed by the WLE communications team. Contact Michael Victor (m.victor@cgiar.org) to submit photos.

WLE is looking for images that depict the interconnections between water, land and ecosystems. We want images that display a modern face to ecosystems and agriculture (but we would like to move away from the typical imagery used, such as farmers with watering cans, hoses, buckets, etc.). Note: In general, WLE prefers to avoid the use of photos depicting children, except in cases where a photo of a family is taken to perhaps represent the impact of a particular initiative on the household.

PHOTO SUBMISSION:

Submit high-resolution photos (minimum 300 dpi) to Michael Victor (m.victor@ cgiar.org) via email. Submit the original files and do not embed the photos within a word document or powerpoint presentation.

The photo(s) submitted should contain the following:

1. Title



Accepted title: Hedgegrow grass prevents soil erosion

Note: the title used must reflect what the image is about and not simply describe the obvious (e.g., not accepted: man holds grass. What type of grass is it? Why is the grass important?)

Do not use underscores or hyphens in the title.

- 2. Caption: a further explanation of the photo that contains the following:
 - a. Event name/project title
 - b. Name of the person(s) in the photo (if possible)
 - c. The month and the year the photo was taken
 - d. The name of the city/country where the photo was taken
 - e. The name of the photographer in the following format: Photo credit: cc: Georgina Smith/CIAT
- 3. Tags:
 - a. Subject tag: e.g., soil erosion
 - b. Region/country tag: Vietnam, South East Asia, Mekong
 - c. Organization tag if relevant, e.g., CIAT; WLE-related photos that are uploaded on partner Flickr sets should contain the WLE tag
- 4. All photos on Flickr should be assigned to a set
 - a. Identify the name of the set where possible. E.g., Global Landscapes Forum
- 5. License: the default Flickr license is 'Attribution, Noncommercial, Share Alike' and 'Anyone can see this photo'. Inform the WLE team if there are any issues and if the photographer is not comfortable using this license.

PUBLICATION GUIDELINES

These guidelines are in line with IWMI publication policies as well as other emerging CGIAR research program policies. They will be updated and revised based on feedback and experience. If you have any questions, please contact Michael Victor, m.victor@cgiar.org

OPEN ACCESS

CGIAR and thus WLE have adopted an <u>open access policy</u> that encourages researchers to ensure all publications and international public goods are available through open access licenses. WLE encourages publishing of peer-reviewed articles in open access journals. When you publish in closed journals, please secure proper rights to the publications and intellectual property.

All WLE materials and publications should be published under a <u>Creative</u> <u>Commons license that encourages reuse with attribution</u>.

INFORMING WLE ABOUT PRODUCTS PRODUCED

Please make sure to inform the communications team of all outputs. If you have outputs that you are interested in disseminating widely the team can help you with this. All outputs produced are subject to WLE open access guidelines and should be shared through WLE repositories.

The process for informing will include:

- 1. Inform the WLE communications team of new outputs and work with them from the outset (where possible) to ensure products are relevant, of quality and appropriate for the intended target audience. Such consultations will ensure you get a better product and are not about compliance.
- 2. Authors wishing to produce materials should submit a simple proposal to the communications coordinator (m.victor@cgiar.org) in advance and include draft title, authors, key messages, type of publication, key audiences and dissemination plan.
- 3. The WLE communications team will work with the authors and communication staff at the authors' home institutions to identify communication and dissemination opportunities and jointly disseminate the publication with partner centers.

OUTPUT	WHERE HELD	COMMENTS
Reports, journal articles, posters	WLE CG Space	Send to WLE communications team
Photos	WLE Flickr	Send to communications contact person
Presentations	WLE Slide-share	Send to communications contact person
Videos	WLE Youtube	Send to communications contact person
Internal reports, meeting notes	Wiki/Sharepoint - This is up to the relevant groups to decide	Inform communications contact as to where it should be maintained

DONOR ACKNOWLEDGEMENT

WLE often receives specific funding from a donor who will require that their own branding and visual identity guidelines be applied. Where requested, donor support of WLE-related activities and programs should be acknowledged. The correct logos should also be requested from the donors. Please contact the WLE communications team to help develop a specific set of guidelines that meet everyone's requirements.

In cases where there is no space for the logo, a text-based acknowledgement may be used as in the examples below:

This is an initiative of the CGIAR Research Program on Water, Land and Ecosystems (WLE) in the Greater Mekong, funded in part by the Australian Government.

Or

The CGIAR Research Program on Water, Land and Ecosystems (WLE) is supported by (Please insert the relevant donor name here).

PUBLICATION GUIDELINES

CGIAR FUND ACKNOWLEDGMENTS

All CRP communication products, whether online or in hard copy form (e.g. publications, press releases, newsletters, website stories, blogs, posters, etc.) must acknowledge support received by donors via the CGIAR Fund. It is recommended that one of the following statements be used:

This research is supported by CGIAR Fund Donors

Or

This work is supported by CGIAR Fund Donors

Or

We would like to thank all donors who supported this work/research [choose one] through their contribution to the CGIAR Fund.

All statements should either be hyperlinked to the CGIAR Fund Donors webpage or include this url: http://www.cgiar.org/who-we-are/cgiar-fund/fund-donors-2/

Note: refer to table on page 10 for more on donor, CGIAR Fund and WLE related project acknowledgements.

STANDARDS AND STYLES

WLE has adopted the <u>style guide for writers and editors</u> developed by the International Water Management Institute (IWMI). These standards should apply to all written outputs published under WLE.



Water, Land and Ecosystems



CGIAR Research Program on Water, Land and Ecosystems

127 Sunil Mawatha, Pelawatte, Battaramulla, Sri Lanka Tel: +94 11 2880000, 2784080; Fax: +94 11 2786854 Email: wle@cgiar.org

Website: wle.cgiar.org Agriculture and Ecosystems Blog: wle.cgiar.org/blogs

IN PARTNERSHIP WITH:

